#### The I-84 Hartford Project


# Public Advisory Committee Meeting #1

October 16, 2013



## Purpose of This Meeting

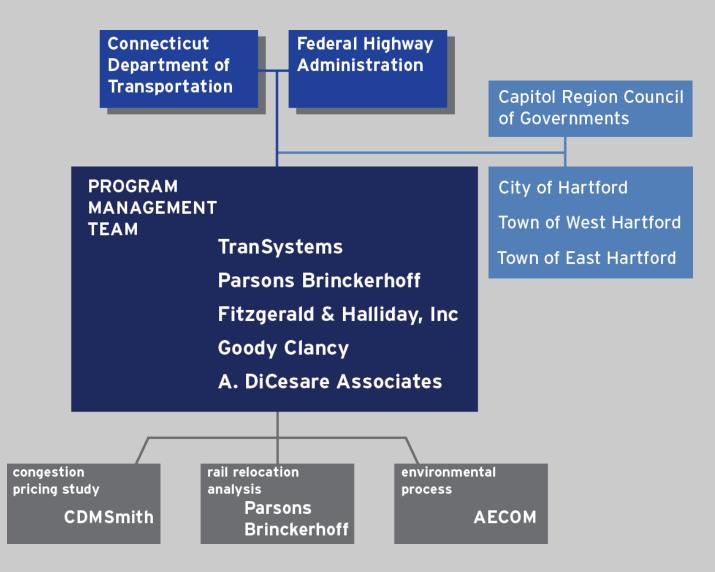
- 1. Getting acquainted
- 2. Clarifying the PAC's role and process
- 3. Clarifying the project mission
- 4. Reviewing the basics together



# Getting to Know Each Other



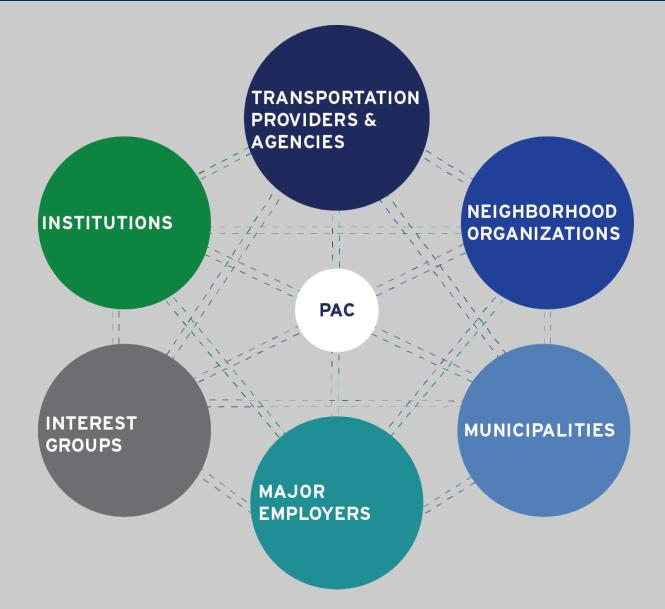
#### **Project Team**



# The PAC Process: Composition and Role



#### **PAC** Composition





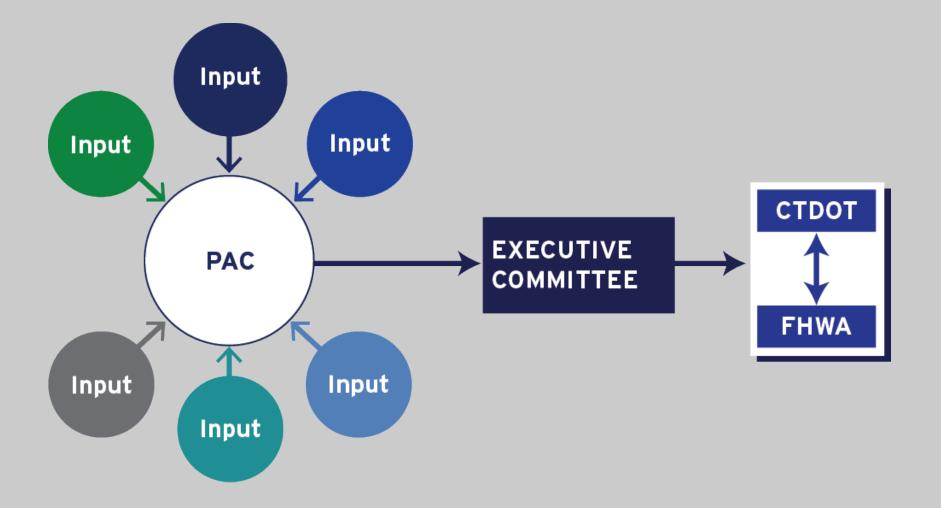
## PAC Membership

AAA Aetna Amtrak Archdiocese of Hartford ArtSpace Asylum Hill Neighborhood Association **Bike Walk Connecticut** Business for Downtown Hartford City of Hartford Coalition to Strengthen Sheldon/Charter Oak **Neighborhoods Conference of Churches Connecticut Motor Transport Association** Frog Hollow Neighborhood Revitalization Zone Greater Hartford Transit District Hartford Courant Hartford Hospital

Hartford Preservation Alliance HUB of Hartford Metro Hartford Alliance Northside Institutions Neighborhood Alliance Parkville Revitalization Association Peter Pan Bus Saint Francis Hospital Southern Connecticut Railroad State of Connecticut Department of Administrative Services The Hartford Town of Fast Hartford Town of West Hartford Travelers Trinity College West End Civic Association



PAC Process





Role of the PAC

To be instrumental in helping to craft a successful outcome, by:

- 1. Attending meetings, reviewing material and educating yourself on the issues
- 2. Sharing viewpoints and ideas in project dialog
- 3. Being a link between the study team and the community--in both directions
- 4. Helping reach consensus on project issues and alternatives—while honoring differences in opinion and perspective
- 5. Supporting the consensus of the PAC

#### **Project Background**

# Recapping the HUB of Hartford Study

## **Project Background**

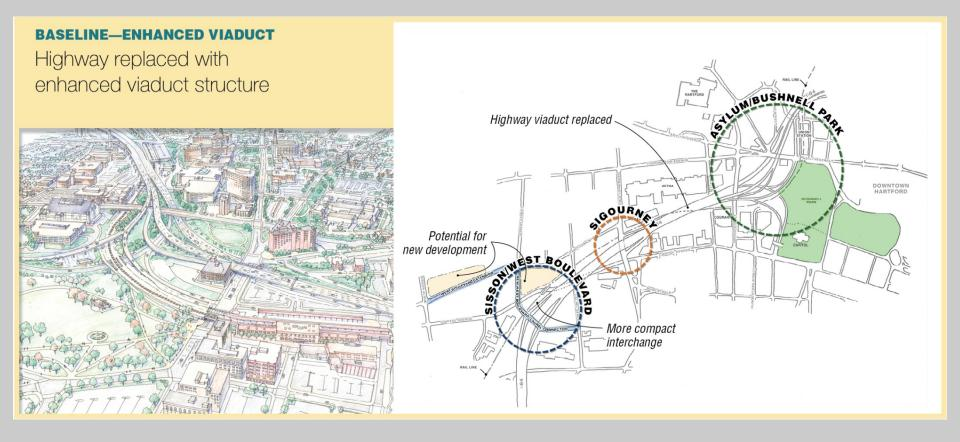
- CTDOT originally evaluated viaduct replacement
- HUB study looked at additional concepts in 2010

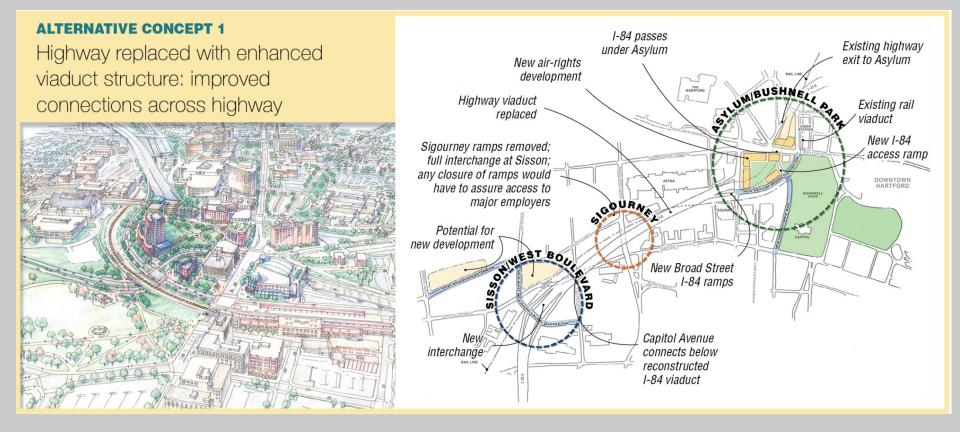
INTERSTAT

- Significant public input gained
- Concepts only no engineering
- CTDOT committed to evaluate additional solutions that have the potential for win-win outcomes









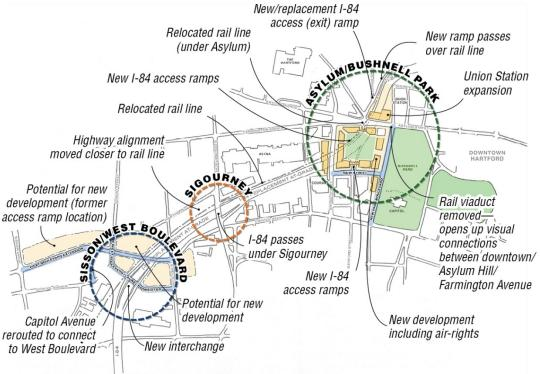


#### **ALTERNATIVE CONCEPT 2**

INTERSTATE

Viaduct replaced with surface roadway; rail line relocated to north side of I-84; city reconnected across highway







#### **ALTERNATIVE CONCEPT 3** New/replacement I-84 Viaduct replaced by tunnel; rail line access (exit) ramp Relocated rail line New ramp passes relocated to north side of I-84; city (under Asylum) over rail line BUSHN reconnected across highway New I-84 access ramps Union Station expansion Potential for new airrights development over highway tunnel DOWNTOWN HARTFORD GOU Potential for new Rail viaduct development (former removed-opens up access ramp location) ST BO visual connections I-84 passes under between downtown/ Sigourney Asylum Hill/ Farmington Avenue Rail line located on 5 surface (not in tunnel) New mixed-use New I-84 Capitol Avenue development Potential for new access ramps including open rerouted to development space over highway connect to West Boulevard New interchange

#### About I-84 Hartford

# What is The I-84 Hartford Project?



## What is the Project?

#### Mission:

 With active engagement of the public, to evaluate all reasonable options for the replacement of this section of I-84 through Hartford and to build the resulting project.

#### Phases:

- I. Data collection and analysis
- II. Development of design alternatives
- III. Environmental documentation
- IV. Design
- V. Construction



## Where is the Project?

- Study area and project limits still being defined
- Project analysis from Flatbush Avenue to I-91
- Impact analysis area fluctuates for each resource





## Why Do We Need It?

- Bridge Structure Deficiencies
- Traffic Operational and Safety Deficiencies
- Mobility Deficiencies





## **Bridge Structure Deficiencies**

- Viaducts were built in 1960s
- Poor condition overall due to age
- 80% of highway is supported by viaducts (30 acres)
- Maintenance costs are very high





#### **Operational and Safety Deficiencies**

- Originally designed for 55,000 vehicles/day
- Closely spaced entrance and exit ramps
- Mainline weaving maneuvers / Lane Continuity
- Lack of shoulders





## **Mobility Deficiencies**

- Significant traffic delays
- Pedestrian environs
- Bicycle connections



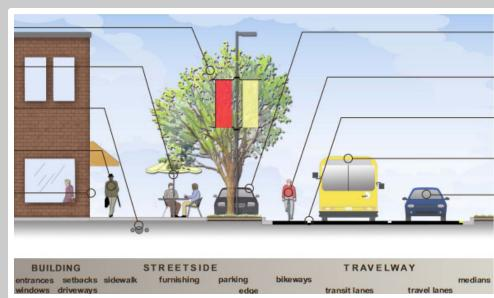






Opportunities

- Economic development
- Neighborhood ambience and connectivity
- Enhanced mobility
  - Bicycle
  - Pedestrian
  - Transit
  - Vehicular
- Synergies with other regional, state, and local projects






## **Project Complexities**

#### Many complexities and interrelated efforts:

- Very constrained corridor
- Multiple travel needs
- Many modes in corridor
  - East Coast Greenway
  - CTFastrak
  - Commuter rail

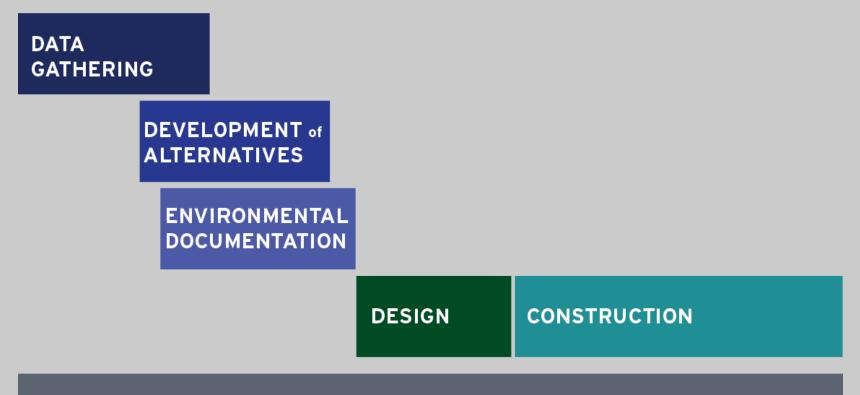


- Environmental impact evaluation
- How do we pay for it?
- Possible relocation of railroad through Hartford



**Project Schedule** 

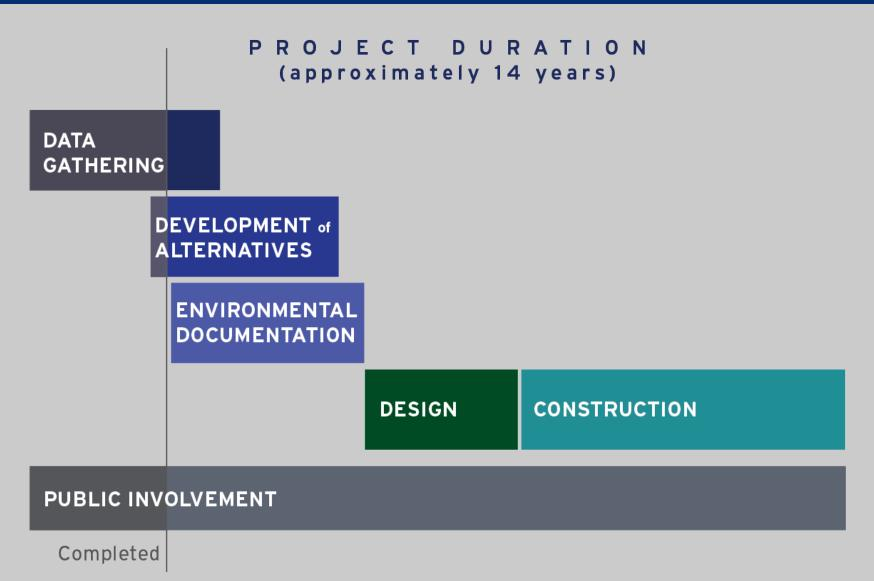
P R O J E C T D U R A T I O N (approximately 14 years)



PUBLIC INVOLVEMENT



#### Where Are We Now?



# A Few Keys To Success



<u>ALL</u> aspects of the project are important, but a few are particularly critical to keep the project moving along smoothly. These include:

- 1. Fulfilling the requirements of the National Environmental Policy Act (NEPA) and the Connecticut Environmental Policy Act (CEPA).
- 2. Actively engaging stakeholders and listening to their comments and concerns
- 3. Careful evaluation of alternatives

# Environmental Process: NEPA and CEPA



National Environmental Policy Act (NEPA - 1969) Connecticut Environmental Policy Act (CEPA - 1971)

Purpose: To promote better decision-making by ensuring

- That a full set of reasonable alternatives is evaluated
- That the impacts (and to whom they accrue) are understood before decisions are made
- That impacts are avoided, minimized or mitigated



#### **Environmental Process: First Steps**

- 1. Baseline Environmental Conditions
- 2. Purpose & Need
- 3. Scoping





## What is Purpose & Need?

- Describes the transportation problems we're trying to solve
- Limits the range of alternatives that are "reasonable, prudent and practicable"
- Assists with the eventual selection of a preferred alternative
- Is clear, well-justified, specific and comprehensive
- P&N is the <u>foundation</u> for the selection of a course of action



- Scoping is the formal process where agency and public input is sought on 2 key NEPA/CEPA elements:
  - Range of alternativesKey issues to be evaluated
- Agency Scoping Meeting
- Public Scoping Meeting
- Scoping Summary Report

# Hearing & Responding to the Public



#### Public Involvement Goals

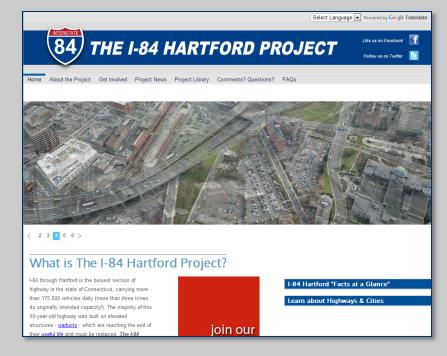
To **engage** many... To **actively** solicit input using many methods... To **use** this input in the development of win-win solutions...





#### **Outreach Methods**

- Stakeholder interviews
- PAC
- Website: www.I84Hartford.com
- Social media (Facebook, Twitter)
- Newsletters
- E-bulletins
- Public meetings





#### What We've Heard...

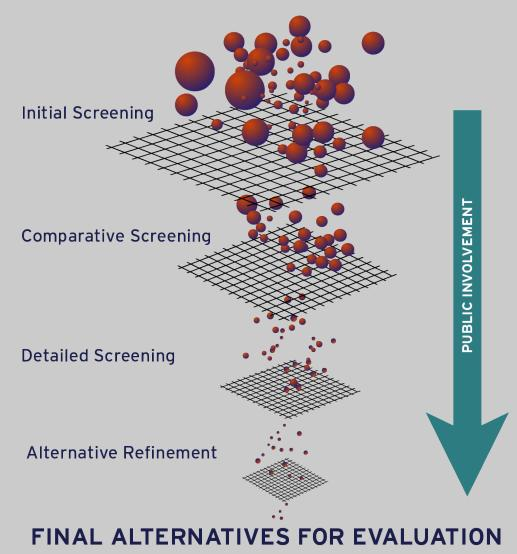
SERVICE INTERRUPTIONS DU WHAT IS THE PROJECT'S PRIORITY? ASSESS	RING CONSTRUCTION
TRAFFIC OVERFLOW ONTO LOCAL STREETS       WHEN WILL CONSTRUCTION START?         KEEP UNION STATION       HOW TO DEFINE PROJECT SUCCESS?         CONNECTED TO DOWNTOWN       HOW TO DEFINE PROJECT SUCCESS?	
PEDESTRIAN & BIKE SAFETY FUNDING & TOLLS ECONOMIC DEVELOPMENT	UNCOVER PARK RIVER POLLUTION ANALYSIS OF ALTERNATIVES ACCESSIBLE PROJECT TEAM
STREAMLINE TRUCKING HIGHWAY'S NEW FOOTPRINT WHAT BECOMES OF STATE LAND? LEARN FROM SIMILAR PROJECTS CROSS-CORRIDOR CONNECTIVITY	VEHICLE INCLUDE ACCESS RAMP METERING PRESERVE HISTORIC BUILDINGS
COLLABORATION WITH HIGH SPEED RAIL MARKE NEW STRUCTURES AESTHETICALLY PLEASING DISCOURAGE VEHICLE USE CHANGING ON/OFF RAMPS RELOCATING RAILS WEST OF I-84 RELOCATING RAILS WEST OF I-84 RING BENEATH THE VIADUCT PARKING BENEATH THE VIADUCT PREDICTING FUTURE TRAFFIC VOLUMES MAKE GREEN DECISIONS	

# Getting to the Right Alternatives



#### Screening of Alternatives

#### FULL RANGE OF ALTERNATIVES





## How Will Decisions Be Made?

- CTDOT and FHWA have legal and regulatory mandate to make project decisions in the public interest
- We must also comply with all applicable laws and regulations—of which there are MANY
- We are also charged to actively engage stakeholders to help define issues, alternatives and the public interest

We will depend on PAC and other stakeholder input, along with the various technical analyses, to help us determine the best overall public interest and the best possible solution for the future of I-84 through Hartford. In Closing...

IN PAR

# Next Steps

----



#### Next Steps

- Next PAC meeting(s)
  - Dates
  - Times
  - Location
- Future PAC agenda items
  - What does the data show?
  - What transportation issues need to be solved? ("Needs and Deficiency Analysis")
  - NEPA/CEPA process:
    - Discussion of "Purpose and Need"
    - Scoping process and results
  - Preliminary set of alternatives



Thank You!

We deeply appreciate your time and your commitment to helping us reach the best possible solution for the State, the region and the City.

Your I-84 Hartford Project Team